Smart Communities need Smart Data



Alaska Geospatial Council GeoPortal Technical Working Group

Presented at the Alaska Smart Communities Forum February 7, 2017

Anne Johnson, MS, GISP | <u>anne.johnson@Alaska.gov</u> | (907) 269-0880

People · Systama Data

2006-2012



www.alaskamapped.org

Alaska Statewide Digital Mapping Initiative

Primary goals:

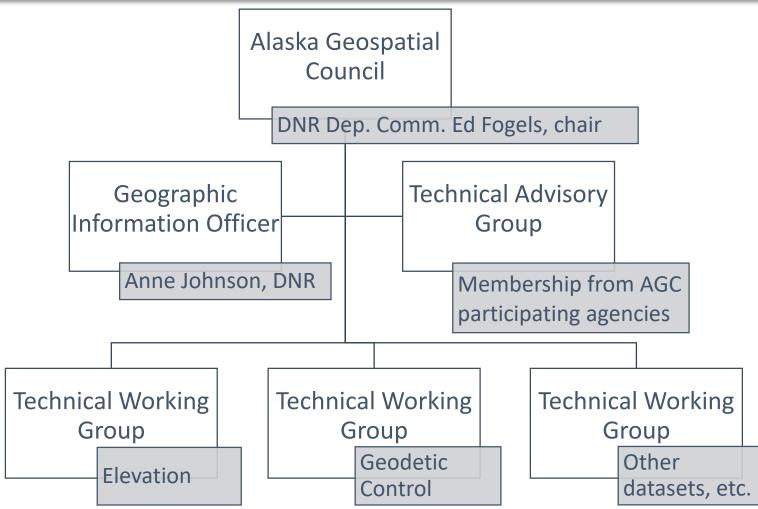


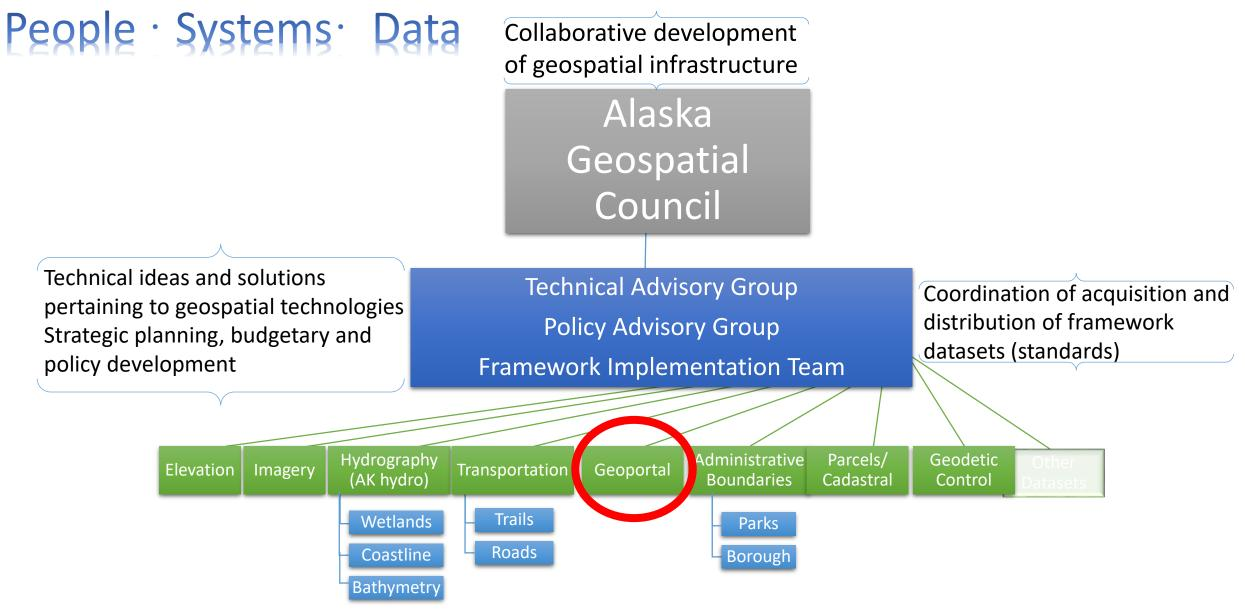
1.<u>Acquire new and better maps</u> for Alaska, and

2.<u>Make existing map products</u> <u>more easily available</u>.

Alaska Geospatial Council





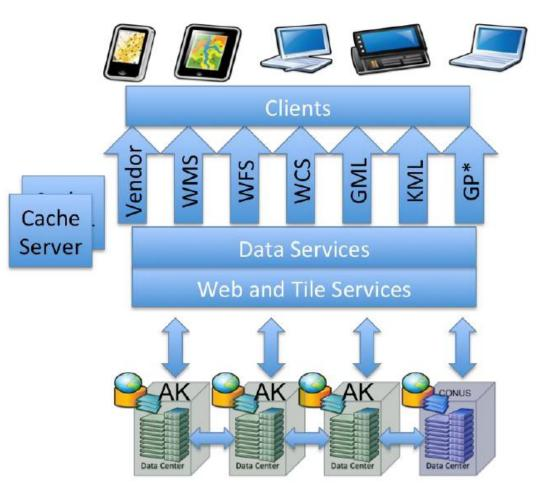


Working Groups: make recommendations for data acquisition, maintenance and distribution to Alaska Geospatial Council; develop data standards and define data models. Additional groups or subgroups deployed as needed.

State Geoportal:

Requirements

Low bandwidth access Map tile download Clip, zip, ship Non-ftp and non-http access Committed funding Metadata publication Reference non-hosted data Authentication for restricted data Data access logs Data collaboration tool COOP capability Data archiving and redundancy



http://agc.dnr.alaska.gov/geoportal.cfm

Alaska Geospatial Council Geoportal Technical Working Group

- Kick off Meeting Nov. 3
- Met Dec. 7 and Jan. 11
 - Alaska Biological Research
 - Alaska Dept. of Environmental Conservation
 - Alaska Dept. of Fish & Game
 - Alaska Dept. of Natural Resources
 - Alaska Dept. of Transportation
 - Alaska Ocean Observing System
 - Dewberry
 - GeoNorth

- Joint Base Elmendorf-Richardson
- Matanuska-Susitna Borough
- Municipality of Anchorage
- Pipeline Open Data Standard
- Resource Data, Inc.
- U.S. Geological Survey
- U.S. Forest Service
- University of Alaska

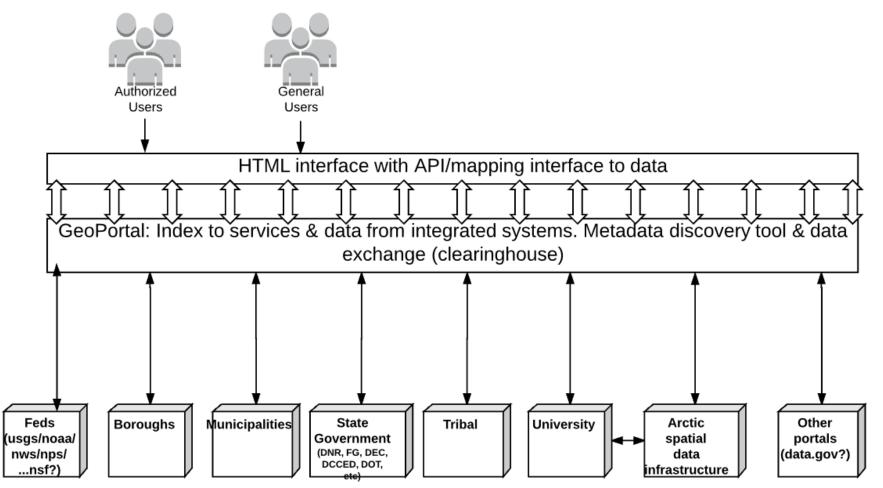
Data Sources

- Google spreadsheet
- 236 data sources added so far
- ~80% with available metadata online
- Problems with metadata consistency

目	Data Sources 📩						anne.johnson@alaska.gov ╺ Comments Anare	
	File Edit View Inser	t Format Data Tools Add-ons Hel ‰ .000123 - Arial - 10		s made 6 days ago by anon s 🔼 - 🔌 - 🖽 - 🖃				
fx	Theme (i.e., transportation	, hydrography, imagery, etc)		_				
	A	в	с	D	E	F	G	
1	Theme (i.e., transportation,	Dataset (Name)	Source (agency)	Point of Contact	Contact email	Contact phone	Considered authoritative?	Metadata Available?
2	cultural	Cities	ADCED/ADNR	GIS Public Access Coordina		907-269-8060	Yes	http://dnr.alaska.gov/r
3	boundaries	ADEC Contingency Planning Regions	ADEC/DNR	GIS Public Access Coordina		907-269-8060	No	http://dnr.alaska.gov/r
4	boundaries	ADFG Game Management Units	ADEG	Rebecca Strauch	rebecca.strauch@alaska.		No	http://anitolookolgol/i
5	Boundary (management)	Commercial Fisheries Statistical Areas	ADFG/CF	Sabrina Larsen	sabrina.larsen@alaska.g		Yes	
3	Boundary (management)	ADFG Game Management Units (and UCI		Rebecca Strauch	rebecca.strauch@alaska		Yes	
7	Boundary (management)	Hunt areas (wildlife)	ADFG/DWC	Rebecca Strauch	rebecca.strauch@alaska		Yes	
3	Boundary (management)	Wildlife management "special areas"	ADFG/DWC	Rebecca Strauch	rebecca.strauch@alaska	. 907-267-2408	Yes	
9	Biology	Anadromous Waters Cataog	ADFG/SF/RTS	J Johnson	dfg.dsf.gis@alaska.gov	907-267-2337	Yes	
0	Biology	Habitat Management Guides	ADFG/SF/RTS	Jason Graham	Jason.graham1@Alaska.	907-267-2326	Archive	
1	Boundary (management)	Sport Fish Regulations	ADFG/SF/RTS	Jason Graham	Jason.graham1@Alaska.	907-267-2326	Yes	
2	boundaries	Administrative Large Parcels	ADNR	GIS Public Access Coordina	dnr.gispub@alaska.gov	907-269-8060	Yes	http://dnr.alaska.gov/
3	boundaries	Alaska Seaward Boundary	ADNR	GIS Public Access Coordina	dnr.gispub@alaska.gov	907-269-8060	Yes	http://dnr.alaska.gov/
ł	boundaries	ANCSA Corporations	ADNR	GIS Public Access Coordina	dnr.gispub@alaska.gov	907-269-8060		http://dnr.alaska.gov/
5	boundaries	Conservation System Units	ADNR	GIS Public Access Coordina	dnr.gispub@alaska.gov	907-269-8060	No	http://dnr.alaska.gov/
;	boundaries	DNR Regions	ADNR	GIS Public Access Coordina	dnr.gispub@alaska.gov	907-269-8060	Yes	http://dnr.alaska.gov/
	boundaries	Election Districts 1994	ADNR	GIS Public Access Coordina	dnr.gispub@alaska.gov	907-269-8060	Yes	http://dnr.alaska.gov/
	boundaries	Election Districts 2002	ADNR	GIS Public Access Coordina	dnr.gispub@alaska.gov	907-269-8060	Yes	http://dnr.alaska.gov/
	boundaries	Election Districts 2006	ADNR	GIS Public Access Coordina	dnr.gispub@alaska.gov	907-269-8060	Yes	
	boundaries	Recording Districts	ADNR	GIS Public Access Coordina	dnr.gispub@alaska.gov	907-269-8060	Yes	http://dnr.alaska.gov,
	boundaries	Rural Education Attendance Areas	ADNR	GIS Public Access Coordina	dnr.gispub@alaska.gov	907-269-8060	Yes	http://dnr.alaska.gov/
	boundaries	Soil & Water Conservaton Districts	ADNR	GIS Public Access Coordina	dnr.gispub@alaska.gov	907-269-8060	Yes	http://dnr.alaska.gov/
	boundaries	State Park Units through ILMA	ADNR	GIS Public Access Coordina	dnr.gispub@alaska.gov	907-269-8060	Yes	http://dnr.alaska.gov/
	classification	Disposable Interest	ADNR	GIS Public Access Coordina	dnrσisnuh@alaska.σαν	907-269-8060	Yes	http://dnr.alaska.gov/
5	classification	General Land	ADNR	GIS Public Access Coordina		907-269-8060	Yes	http://dnr.alaska.gov/
	classification	Habitat Land	ADNR	GIS Public Access Coordina		907-269-8060	Yes	http://dnr.alaska.gov/
	classification	Legislatively Designated Areas	ADNR	GIS Public Access Coordina		907-269-8060	Yes	http://dnr.alaska.gov/
3	classification	Miscellaneous	ADNR	GIS Public Access Coordina		907-269-8060	Yes	http://dnr.alaska.gov/
	classification	Recreation Land	ADNR	GIS Public Access Coordina		907-269-8060	Yes	http://dnr.alaska.gov/
	classification	Reserved Use	ADNR	GIS Public Access Coordina		907-269-8060	Yes	http://dnr.alaska.gov/
	classification	Special Use Land	ADNR	GIS Public Access Coordina		907-269-8060	Yes	http://dnr.alaska.gov/
	cultural	Recording District Offices	ADNR	GIS Public Access Coordina		907-269-8060	Yes	http://dnr.alaska.gov/
	cultural	USGS Place Names	ADNR	GIS Public Access Coordina		907-269-8060	Yes	http://dnr.alaska.gov/
	environmental	AKP 1989 Shoreline Oiling	ADNR	GIS Public Access Coordina		907-269-8060	Yes	http://dnr.alaska.gov/
5	environmental	CIK 1989 1990 Shoreline Oiling	ADNR	GIS Public Access Coordina		907-269-8060	Yes	http://dnr.alaska.gov/
	environmental	CIK 1989 Shoreline Oiling	ADNR	GIS Public Access Coordina		907-269-8060	Yes	http://dnr.alaska.gov,
	environmental	CIK 1991 Shoreline Oiling	ADNR	GIS Public Access Coordina		907-269-8060	Yes	http://dnr.alaska.gov/
	environmental	ESI Aleutian Islands	ADNR	GIS Public Access Coordina GIS Public Access Coordina		907-269-8060	Yes	http://dnr.alaska.gov,
	environmental	ESI Bristol Bay	ADNR	GIS Public Access Coordina		907-269-8060	Yes	http://dnr.alaska.gov,
	environmental	ESI Cook Inlet	ADNR	GIS Public Access Coordina GIS Public Access Coordina		907-269-8060	Yes	http://dnr.alaska.gov,
	environmental	ESI Kodiak	ADNR	GIS Public Access Coordina GIS Public Access Coordina	0, 2, 0	907-269-8060	Yes	http://dnr.alaska.gov,
	environmental	ESI North Slope	ADNR	GIS Public Access Coordina GIS Public Access Coordina		907-269-8060	Yes	http://dnr.alaska.gov,
	environmental	ESI Northwest Arctic	ADNR	GIS Public Access Coordina GIS Public Access Coordina		907-269-8060	Yes	http://dnr.alaska.gov
	environmental	ESI Northwest Arctic	ADNR	GIS Public Access Coordina GIS Public Access Coordina		907-269-8060	Yes	http://dnr.alaska.gov,
	environmental	ESI Southeast	ADNR	GIS Public Access Coordina		907-269-8060	Yes	http://dnr.alaska.gov,
	environmental	ESI Western	ADNR	GIS Public Access Coordina GIS Public Access Coordina		907-269-8060	Yes	http://dnr.alaska.gov,
	environmental	KAP 1989 1990 Shoreline Oiling	ADNR	GIS Public Access Coordina GIS Public Access Coordina		907-269-8060	Yes	http://dnr.alaska.gov,
	environmental	KAP 1989 1990 Shoreline Oiling KAP 1991 Shoreline Oiling	ADNR			907-269-8060	Yes	
				GIS Public Access Coordina				http://dnr.alaska.gov/
9	environmental environmental	KOD 1989 Shoreline Oiling	ADNR ADNR	GIS Public Access Coordina		907-269-8060	Yes	http://dnr.alaska.gov/
	environmental	Large Parcel Habitat Acquisitions	AUNK	GIS Public Access Coordina	. am.gispub@alaska.gov	907-269-8060	Yes	http://dnr.alaska.gov/

ALASKA GEOPORTAL CONCEPTUAL OVERVIEW

Safe
 Sustainable
 Reliable
 Stable



Many agencies and organizations are already providing data. A state geoportal will search registered locations for datasets and return matching results to users. Data is not stored by the geoportal, which serves only as an indexed reference system which passes requests to hosting agencies.

Alaska Department of Natural Resources



• 7 Divisions

- <u>Agriculture</u>, <u>Forestry</u>, <u>Geological &</u> <u>Geophysical Surveys</u>, <u>Mining</u>, <u>Land &</u> <u>Water</u>, <u>Oil & Gas</u>, <u>Parks and Outdoor</u> <u>Recreation</u>, and <u>Support Services</u>
- Esri Geoportal
- ArcGIS Online
- ArcGIS Open Data
- <u>Alaska State Geospatial Data</u> <u>Clearinghouse</u>

Welcome to Alaska Department of Natural Resources Open Data Beta Site

Your gateway to accessing geo-spatial land and resource data, applications, maps, and publications produced and maintained by the Department of Natural Resources.

This is the community's public platform for exploring and downloading open data, discovering and building apps, and engaging to solve important local issues. You can analyze and combine Open Datasets using maps, as well as develop new web and mobile applications. Let's make our great community even better, together!

Using This Site

Use the search bar at the top of the page to find data relating to topics of interest. As you browse through the different datasets, the extent of each will be displayed on the map. Once you find what you are looking for, select the dataset from the list to be able to view the data and get options for download.

Note: To view a list of all available datasets type an asterisk '*' into the search bar above.

The Divisions and Offices of the Alaska Department of Natural Resources

ArcGIS Online



Questions?

Anne Johnson
Geospatial Information Officer
Alaska Department of Natural Resources
(907) 269-0880 | anne.johnson@alaska.gov